





# Report and Status of the Small Satellite DCS Use Concept Validation Project

**Technical Working Group Meeting** 

Beau Backus

24 April 2019



#### **Issue: Growing Demand for 400 MHz**



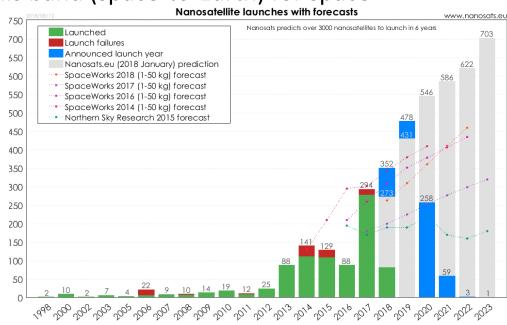
 DCS Transmitters, located throughout the United States & Protectorates (US&P) as well as many other countries, use the 401 MHz band to uplink to the DCPR on GOES (and others) satellites in geosynchronous and nongeosynchronous orbits.

Satellites are also allocated to use this band (space-to-Earth) for space

operations purposes.

 Typically, these satellites transmit in all directions relatively equally and thus also radiate in direction of GOES and other DCS receiving satellites.

o This energy, aggregated across multiples of these satellites (even multiples of constellations) is expected to become a significant source of RFI to the DCS system in time.

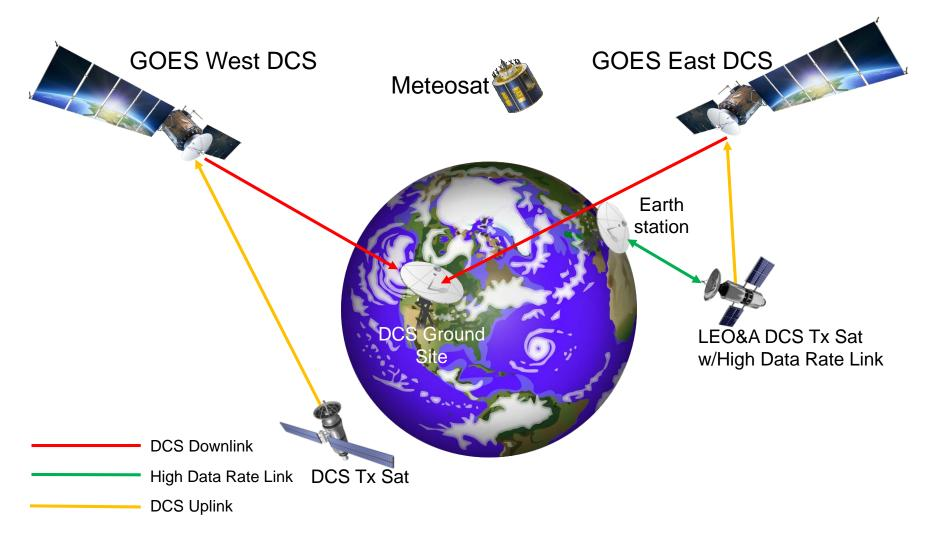


DCS – Data Collection SystemDCPR – Data Collection Platform RadioRFI – Radio Frequency Interference



# Concept: Use of DCS for Satellite Telemetry, Tracking and Small Data

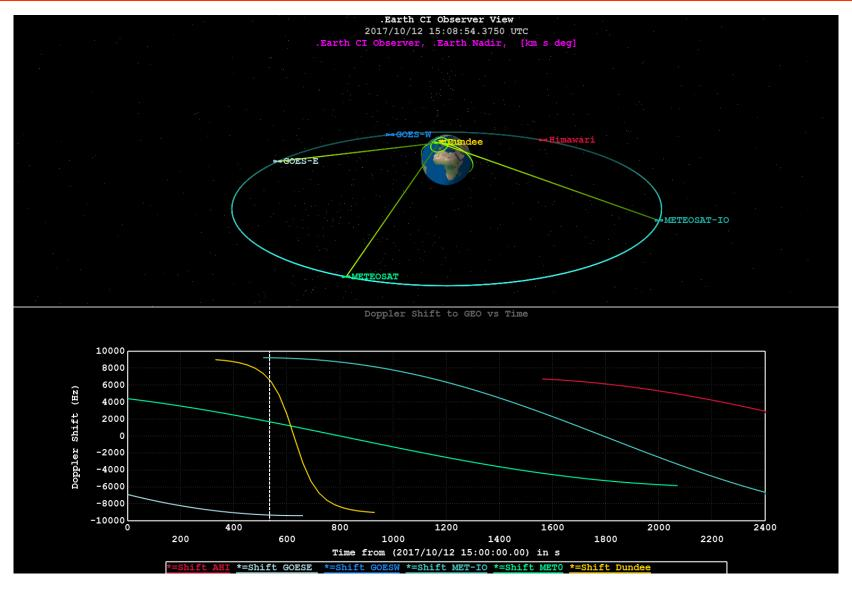






## Most Challenging Issue: Doppler







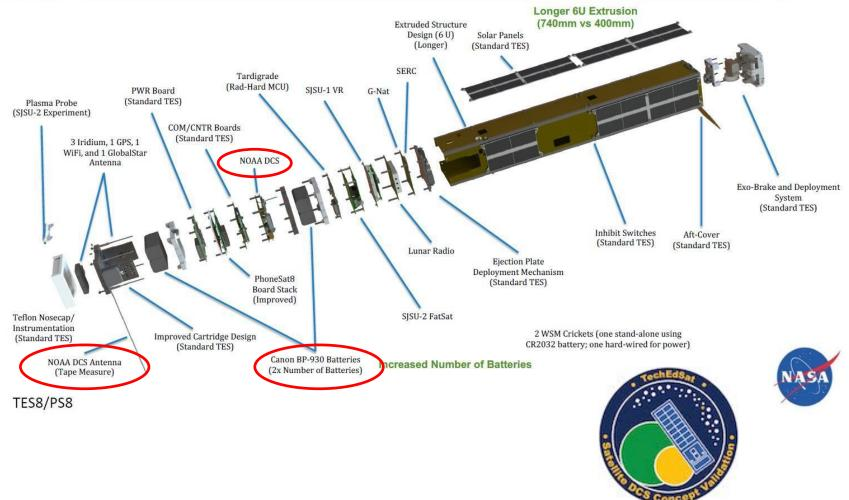
#### TechEdSat-8





#### TES-8 Exploded View - with TES-6 Comparison







# **TechEdSat-8 Ejection**





#### **Satellite DCS Use Test Status**



#### TechEdSat-8

- Satellite Failure loss of solar power regeneration.
- No actual testing of Satellite DCS use prior to failure

#### TechEdSat-9

- Launch in late summer
- Test concept for satellite DCS use
- Some tests without Doppler correction
- Plan for ground site collection for additional validation
- Work with EUMETSAT on detecting TES-9 tests



### Satellite DCS Use Test Status (cont.)




- TechEdSat-10
  - International DCS testing with EUMETSAT/Meteosat
  - Develop an operational case for satellite use of DCS
  - Remove Doppler correction
    - Modify DMODs to support Doppler shifts
    - Use random transmit DCS channels
  - Enable command selection between 300 bd/100 bd with respective modulations
  - Command select frequency/channels
  - Launch in early 2020



#### **Satellite DCS Use Future Work**



- Develop two way communications (via GOES)
- Use of higher data rates (1200/1600 bd)
- Alternative modulation schemes for improved efficiencies
- Exploring potential use of DCS for monitoring the surface of Mars





#### **Assessment of Benefits**



#### Risk Reduction

- Band allocated to allow space to Earth transmission for satellite operations
- Satellites primarily transmit in all directions (omnidirectional antennas)
  - Radiate in the direction of GOES and other DCS receiving satellites
  - Radiated energy, aggregated across multiples of these satellites is expected to become a problematic source of RFI to the DCS
- DCS enables improved control of the radiated energy to work with the other DCS transmitters and minimize interference
- DCS will assist in decreasing risk of interference but will not eliminate it

#### Other Benefits to GOES DCS

- Increased use of the DCS channels, some of which are currently underutilized.
- Low cost enablement of scientific, educational, and development satellite low data rate communications to respective mission centers
- Ability to enable LEO&A during clustered deployments
- Projected demand for enabling two-way communications capabilities of the DCS while in view of GOES
- Demonstrated continued efforts by meteorological community to facilitate good spectrum stewardship and efforts towards responsible sharing of spectrum resources.



#### Conclusion



- The Satellite DCS Use Concept Validation Project is proceeding well.
  - We experienced a roughly 6 month schedule change due to TES-8 host power failure
  - TES-9 and TES-10 are on tracking well to the schedule.
- Team, consisting of NOAA NESDIS, NASA Ames, Microcom Design, and EUMETSAT, are confident of a successful outcome.
- Validation of the satellite DCS use concept and operational considerations over the next 18 months.
  - In cooperation with the international EUMETSAT DCS community
  - Intent to expand the availability of DCS satellite use on an international basis.

